# City of Santa Clara

Study Session 18-842 6/26/2018

City Council Meeting - June 26, 2018

# Study Session: Tasman East Specific Plan Update

Study Session





## Tasman East Specific Plan Study Session

#### **Meeting Objectives**

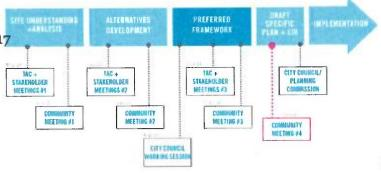
- 1) Project Schedule
- 2) Key Plan Elements
  - · Land Use
  - · Open Space
  - Streetscape
  - Affordable Housing





## Tasman East Specific Plan Progress Report

- Analysis & Outreach
   January 2017 July 2017
- Plan Development
   July 2017 June 2018
- EIR Circulation June 28, 2018
- Planning Commission October 24, 2018
- Council Consideration
   November 14, 2018

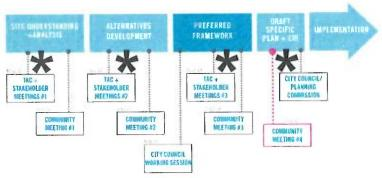




## Tasman East Specific Plan Progress Report

#### Study Sessions \*

- April 11, 2017 Placemaking
- June 6, 2017
   Density, Open Space,
   and Street Network
- February 6, 2018
   Open Space Strategy
- June 26, 2018
   Draft Plan Elements





# Tasman East Specific Plan Progress Report

#### Community Meeting #4 - June 7, 2018

- Workshop Format
- · Topics Discussed
  - Street Network
  - Parks
  - Public Realm
  - Approval Process
  - Trail Access
  - Community amenities and public programming









## Tasman East Specific Plan Plan Elements

Dedicated Open Space areas will be implemented through the City's Parkland Dedication Ordinance.

#### Land Use Plan (Presented to Council on June 6, 2017)

- · Residential / Mixed-Use
- · "Main Street"
- Distributed Open
  Space Network

  Distributed Open
  Space Required Grand Floor

  Required Grand Floor

  Required Grand Floor



City Place

2nd Street



#### Land Use Plan

- 4,500 Dwelling Units
- Typical Residential Density 100 – 120 Units per Acre
- 5 8 Stories + Towers
- 106,000 Commercial Sq. Ft.

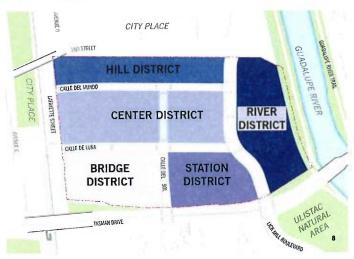




## Tasman East Specific Plan Plan Elements

#### **Plan Area Districts**

- Differing Character
- Enable Phasing





Tasman East Specific Plan

**Plan Elements** 

#### Open Space Strategy (Presented to Council on February 6, 2018)

- · 10 Acres of Open Space
- · Distributed by Districts
- Dedicated Open Space
- Greenways
- Publicly Accessible Areas
- · Private Open Space
- · Regional Connections
- Private Maintenance of Smaller Parks





# Tasman East Specific Plan Plan Elements

#### **Open Space Strategy**

- · Placemaking Element
- · Greenways Network
- Connection to Guadalupe River





#### **Open Space Strategy**

- Urban Character
- Connection to Topography





11



## Tasman East Specific Plan Plan Elements

#### **Community Amenities & Services**

- Main Street
- Community Room / Shared Meeting Space
- · Parking Area for Book Mobile
- · Potential School Site









#### **Proposed Shared Meeting Space**

- 1,200 sq. ft. of ground floor space, accessible from public sidewalk/open space
- · Proximity to space for bookmobile
- Tables, chairs, TV/presentation screen, restroom, ADA accessible
- Hours: 6:00 PM 9:00 PM, Monday-Thursday
- Available for City, School District, non-profits, community service organizations, civic associations, neighborhood groups & youth organizations
- · Fee/security deposit consistent with other community rooms



13



## Tasman East Specific Plan Plan Elements

### **Streetscape Design**

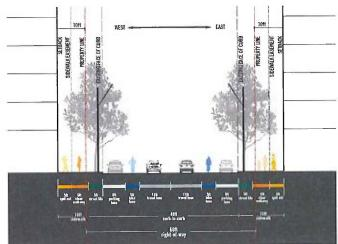
- Placemaking
- · Vehicular Circulation





#### Streetscape Calle del Sol

- 2, 3 and 4-lane configurations
- 2-lane configuration allows separated bicycle lanes
- 3-lane configuration provides center turn lane
- 4-lane configuration provides most automobile traffic capacity

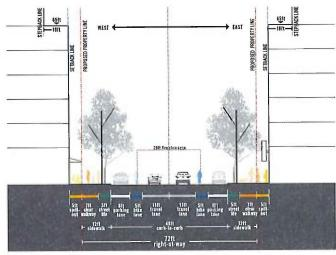




Tasman East Specific Plan Plan Elements

#### Streetscape Calle del Sol – North of Calle de Luna

- New Street
- Tied to redevelopment of adjoining parcels
- 2 travel lanes plus bike lanes and on-street-parking





#### **Affordable Housing**

- Phase 1: 10% affordable housing requirement
  - Applications filed by August 1, 2019
  - Planning entitlements by December 1, 2021
- Phase 2: 15% affordable housing requirement
- Reduced requirement (8% / 12%) for units at density > 120 DU/AC
- Reduced requirement (6% / 10%) for units at density > 140 DU/AC



17

# Tasman East Specific Plan Study Session

**Council Input & Discussion** 

1

## City of Santa Clara

City Council Meeting - June 26, 2018

## Study Session: Tasman East Specific Plan Update

Study Session

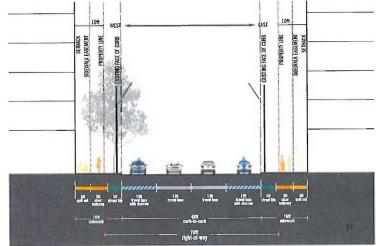


# Tasman East Specific Plan Plan Elements Streetscape Design Calle del Sol 3-lane configuration provides center turn lane Bicycles share vehicular lanes



Streetscape Design Calle del Sol

 4-lane configuration provides most automobile traffic capacity





## **Active Property Owners**

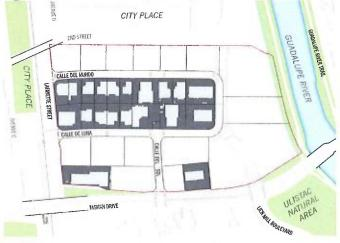


PERKINS+WILL

TASWAN EAST, SANTA CLARA CAT 180206 - City Council Study Session



## **Not Currently Active Property Owners**



TASMAN EAST, SANTA CLARA CA I 180206 - City Council Study Sessice

PERKINS+WILL



#### Lynn Garcia

Studysessin

From:

Mayor and Council

Subject:

FW: COMMENT: 18-842 Study Session on the Tasman East Specific Plan

From: Clysta [mailto:clysta@igc.org]
Sent: Tuesday, June 26, 2018 2:30 PM
To: Manager; Clerk; Mayor and Council

Subject: COMMENT: 18-842 Study Session on the Tasman East Specific Plan

Not enough for parks and open space. The last parks needs' analysis by the city said we need 97 additional acres of parks over the planning horizon. Given the densities in the Tasman East plan and those proposed at other sites the City must find and fund ways to use airspace to create solutions that

- 1) assure that **ground level land is used for native shade trees** and gathering spaces with picnic and open space for <u>diverse</u> uses and at the same time
- 2) create air-space solutions to provide east/west walkways and dedicated sports areas. These mini-cities should contribute to connectivity over the railroad and around power lines and across streets like Lafayette and Great America Parkway that will allow **safe and separate pathways for all pedestrians and cyclists** to enjoy neighboring amenities and that can create new open space for field sports and seating and gathering areas.

Many cities (Phoenix, Monterey, etc.) have vitalized their communities with such solutions. I am hoping that the city is already acting on or considering putting together a vision to connect the high-rise northside using airspace that uses bird-friendly building and planting solutions (a la the Facebook campus?). This Tasman East and future specific plans should be contingent on the creation of a specific parks and open-space vision for the area north of Bayshore. Free public open space that connects pedestrians from the Guadalupe River to Calabazas Creek should be built into that vision.

Thank you for the opportunity to comment. I was able to attend several of the planning sessions and I compliment the Community Development Department on their efforts for transparency and community involvement.

Clysta Seney, unable to attend tonight's session.