RECORD WITHOUT FEE PURSUANT TO GOV'T CODE SECTION 6103

Recording Requested by:
Office of the City Attorney
City of Santa Clara, California

When Recorded, Mail to:
Office of the City Clerk
City of Santa Clara
1500 Warburton Avenue
Santa Clara. CA 95050

Form per Gov't Code Section 27361.6

[SPACE ABOVE THIS LINE FOR RECORDER'S USE]

R	E	S	O	L	U	T	ŀ	0	١	J	١	١٥.	

A RESOLUTION OF THE CITY OF SANTA CLARA, CALIFORNIA, ORDERING THE VACATION OF THE SANITARY SEWER EASEMENT, UNDERGROUND ELECTRIC EASEMENT, GENERAL PURPOSE EASEMENT, EMERGENCY ACCESS EASEMENT, INGRESS EGRESS AND PUBLIC UTILITY EASEMENT AT 2880 NORTHWESTERN PARKWAY [APN 216-28-132 AND 216-28-133 (2020-21)]

BE IT RESOLVED BY THE CITY OF SANTA CLARA AS FOLLOWS:

WHEREAS, the City of Santa Clara currently possesses the Sanitary Sewer Easement, Underground Electric Easement, General Purpose Easement, Emergency Access Easement, Ingress Egress and Public Utility Easement described in Exhibit A and shown on Exhibit B, which Exhibits are incorporated herein by reference. Said Easements were dedicated by that certain documents and maps as mentioned in said Exhibits; and,

WHEREAS, pursuant to Section 8333 of the California Streets and Highways Code, the City Council "may summarily vacate a public service easement" in any of the following cases:

(a) The easement has not been used for the purpose for which it was dedicated or acquired for five consecutive years immediately preceding the proposed vacation.

(b) The date of dedication or acquisition is less than five years, and more than one year, immediately preceding the proposed vacation, and the easement was not used

continuously since that date.

(c) The easement has been superseded by relocation, or determined to be excess

by the easement holder, and there are no other public facilities located within the easement.

NOW THEREFORE, BE IT FURTHER RESOLVED BY THE CITY OF SANTA CLARA AS

FOLLOWS:

1. That the Sanitary Sewer Easement, Underground Electric Easement, General Purpose

Easement, Emergency Access Easement, Ingress Egress and Public Utility Easement

described in Exhibit A and shown on Exhibit B have been superseded by relocation, or

determined to be excess by the easement holders, and there are no other public facilities

located within the easements.

2. That the Sanitary Sewer Easement, Underground Electric Easement, General Purpose

Easement, Emergency Access Easement, Ingress Egress and Public Utility Easement

described and shown in said Exhibits in the City are hereby vacated pursuant to California

Streets and Highways Code Section 8333.

3. That the vacation hereby releases all easement rights and interest of the City referred in

said Exhibits to the current property owner(s).

///

///

III

///

///

///

///

///

4. <u>Effective date</u>	. This resolution shall	become effecti	ve immediately.
I HEREBY CERTIFY	THE FOREGOING	TO BE A TRUE	COPY OF A RESOLUTION PASSED
AND ADOPTED BY	THE CITY OF SANT	A CLARA, CAL	IFORNIA, AT A REGULAR MEETING
THEREOF HELD ON	THE DAY OF _	, 202	1, BY THE FOLLOWING VOTE:
AYES:	COUNCILORS:		
NOES:	COUNCILORS:		
ABSENT:	COUNCILORS:		
ABSTAINED:	COUNCILORS:		
		ATTEST:	NORA PIMENTEL, MMC ASSISTANT CITY CLERK CITY OF SANTA CLARA

Attachments incorporated by reference: 1. Exhibits A and B

K:\Engineering\Engineering\5-LPD\DOC\SC18955 Res vac SSE UGEE GPE EAE IEE PUE.doc

EXHIBIT "A" LEGAL DESCRIPTION FOR: EASEMENT VACATIONS

SANITARY SEWER EASEMENT (S.S.E.)

All of "Easement D" as described in that certain document recorded on May 3, 1971 in Book 9313 of Official Records at Page 621 (Document No. 3998401), Santa Clara County. (See Sheet 1 of Exhibit "B".)

INGRESS EGRESS AND PUBLIC UTILITY EASEMENT (I.E.E. & P.U.E.)

All of the reservations of an easement for ingress and egress, public and City utilities as described in that certain quitclaim document recorded on October 27, 1975 in Book B687 of Official Records at Page 130 (Document No. 5135443), Santa Clara County. (See Sheet 2 of Exhibit "B".)

UNDERGROUND ELECTRICAL EASEMENT (U.G.E.E.)

All of that U.G.E.E. as shown on that certain Parcel Map filed for record on May 2, 1977 in Book 394 of Maps at Page 27, Santa Clara County Records. (See Sheet 3 of Exhibit "B".)

UNDERGROUND ELECTRIC EASEMENT (U.G.E.E.)

All of that 10' x 20' U.G.E.E. as described in that certain document recorded on February 17, 1995 in Book N764 of Official Records at Page 509 (Document No. 12809448), Santa Clara County. (See Sheet 3 of Exhibit "B".)

UNDERGROUND ELECTRIC EASEMENT (U.G.E.E.)

All of that 10' U.G.E.E. and 15' U.G.E.E. as described in that certain document recorded on March 13, 1975 in Book B317 of Official Records at Page 97-101 (Document No. 4964048), Santa Clara County. (See Sheet 3 of Exhibit "B".)

GENERAL PURPOSE EASEMENT (G.P.E.)

All of that G.P.E. as shown on that certain Parcel Map filed for record on February 27, 1981 in Book 480 of Maps at Page 27, Santa Clara County Records. (See Sheet 4 of Exhibit "B".)

UNDERGROUND ELECTRIC EASEMENT (U.G.E.E.)

All of that U.G.E.E. as described in that certain documents recorded on October 20, 2004 in Document No. 18056744 and Document No.18056745 of Official Records Santa Clara County. (See Sheet 5 of Exhibit "B".)

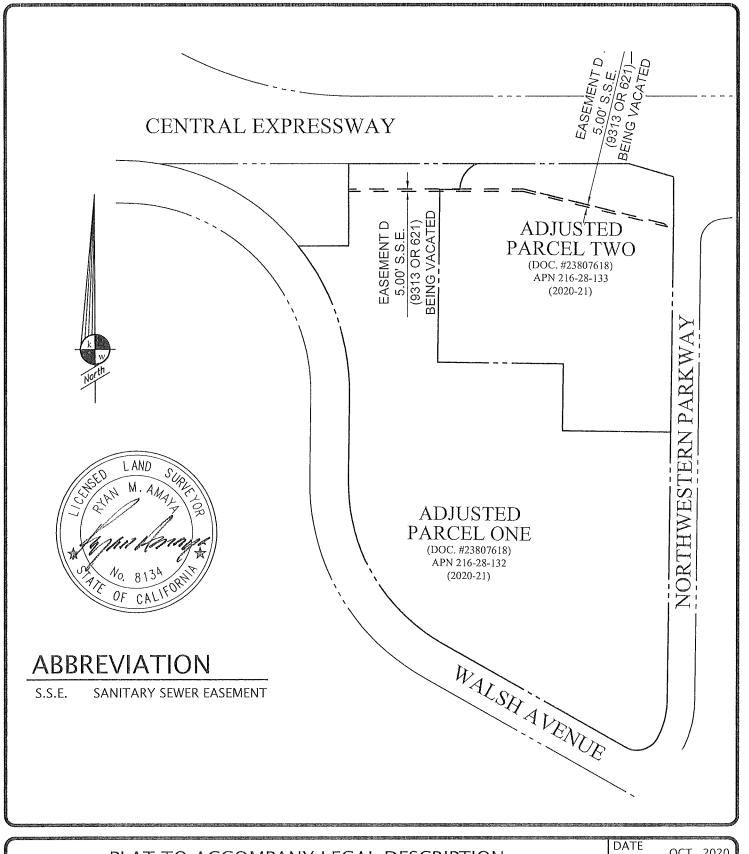
EMERGENCY ACCESS EASEMENT (E.A.E.)

All of that E.A.E. as shown on that certain Parcel Map filed for record on November 20, 2013 in Book 866 of Maps at Pages 11-16, Santa Clara County Records. (See Sheet 6 of Exhibit "B".)

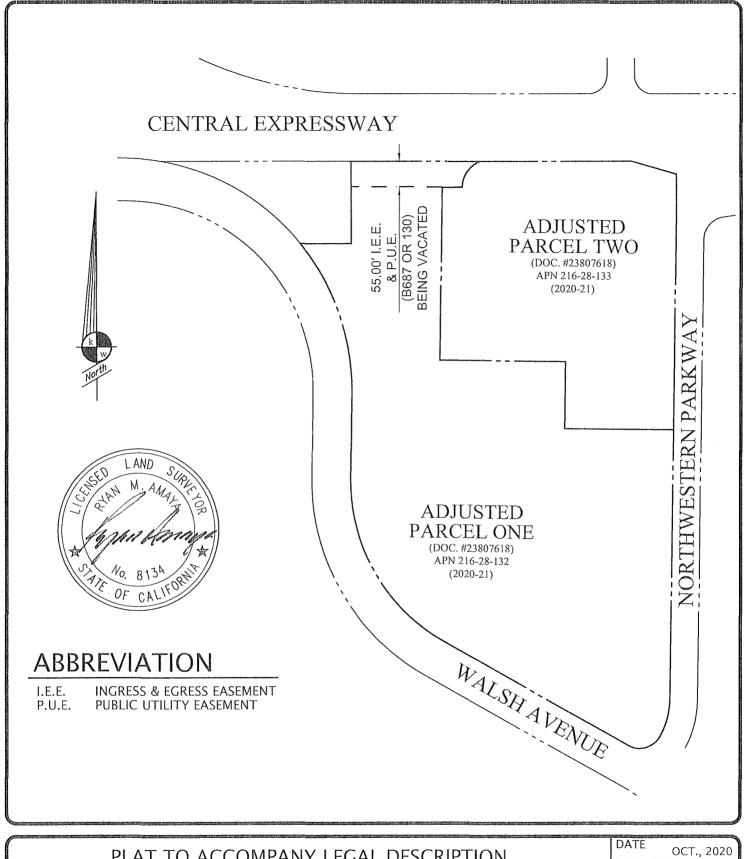
As shown on Exhibit "B" attached hereto and by this reference made a part hereof.

Legal Description prepared by Kier & Wright Civil Engineers and Surveyors, Inc.

10-29-2020	fynn fannys	LAND SUPERIOR
Date	Ryan M Amaya, L.S. 8134	OF CALIFORNIA

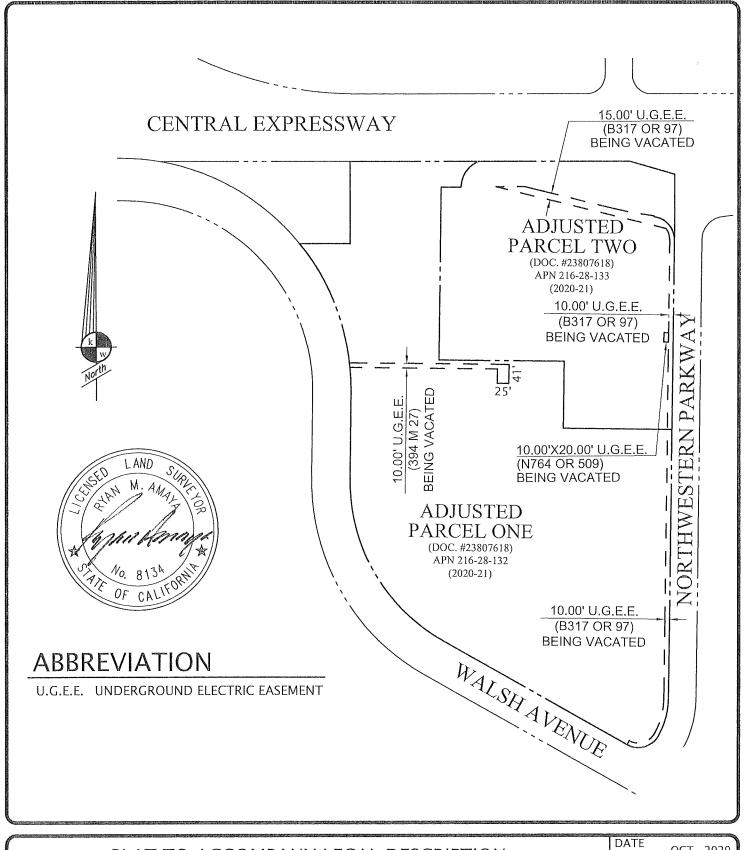


OCT., 2020 PLAT TO ACCOMPANY LEGAL DESCRIPTION **SCALE** FOR: SANITARY SEWER EASEMENT VACATION 1" = 200'DR. BY SANTA CLARA **CALIFORNIA** CCB JOB KIER & WRIGHT A10015-29 EXHIBIT "B" CIVIL ENGINEERS & SURVEYORS, INC. 3350 Scott Boulevard, Building 22 (408) 727 6665 Santa Clara, California 95054 fax (408) 727 5641 SHEET NO. 1 OF 6 USER:cleach E\PRO.ECTS\A10015-29\DXG\SUR\EY\PLATS\VACATION\W FULL\C-PLAT.dwg JANNARY 16, 2017—12:11 PM



PLAT TO ACCOMPANY LEGAL DESCRIPTION SCALE 1" = 200' FOR: I.E.E. & P.U.E. EASEMENT VACATIONS DR. BY SANTA CLARA **CALIFORNIA CCB** JOB KIER & WRIGHT A10015-29 EXHIBIT "B" SHEET NO. CIVIL ENGINEERS & SURVEYORS, INC. (408) 727 6665 fax (408) 727 5641 3350 Scott Boulevard, Building 22 2 of 6 Santa Clara, California 95054 USER: clooch E\PROJECTS\A10015-29\DWG\SURVEY\PLATS\VACATION\III FULL\C-PLAT.dwg JANUARY 16, 2017 12:11 PM

SC18,955



OCT., 2020 PLAT TO ACCOMPANY LEGAL DESCRIPTION **SCALE** 1" = 200' FOR: U.G.E.E. VACATIONS DR. BY **CALIFORNIA** SANTA CLARA **CCB** JOB KIER & WRIGHT A10015-29 SHEET NO. CIVIL ENGINEERS & SURVEYORS, INC. 3350 Scott Boulevard, Building 22 (408) 727 6665 6 Santa Clara, California 95054 fax (408) 727 5641 OF USER: cbeoch | E:\PROJECTS\A10015-29\DXG\SURVEY\PLATS\VACATION\N FULL\C-PLAT.dwg | JANUARY 16, 2017 | 12:11 PM

SC18,955

